Lake Pontchartrain -Threats and Opportunities

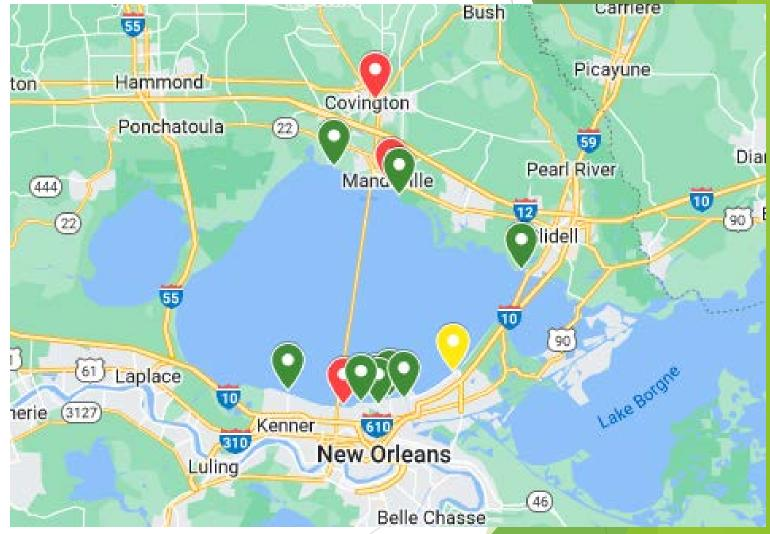
Matt Rota Healthy Gulf

May 22, 2023



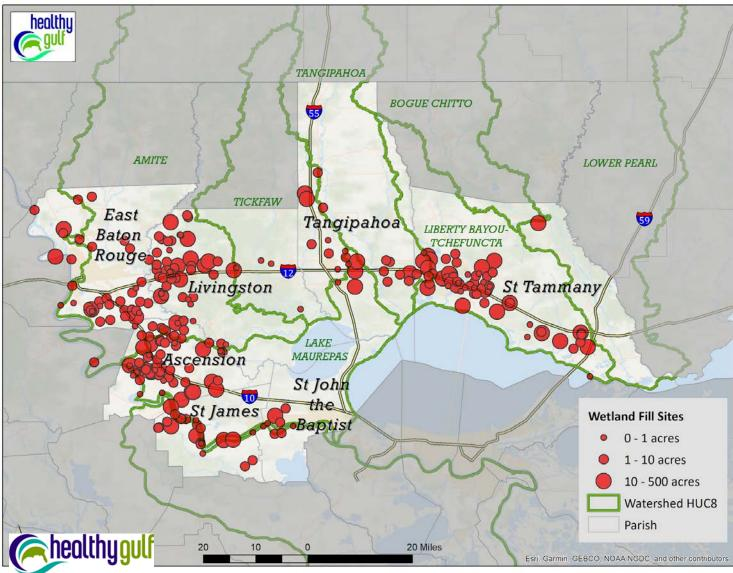
Monitoring

- Regular (real-time weekly) Monitoring
- Increase monitoring to Lake Maurepas and Northshore rivers
- Increase parameters, including nitrogen, ammonia, phosphorus, dissolved oxygen, chlorophyl a, turbidity





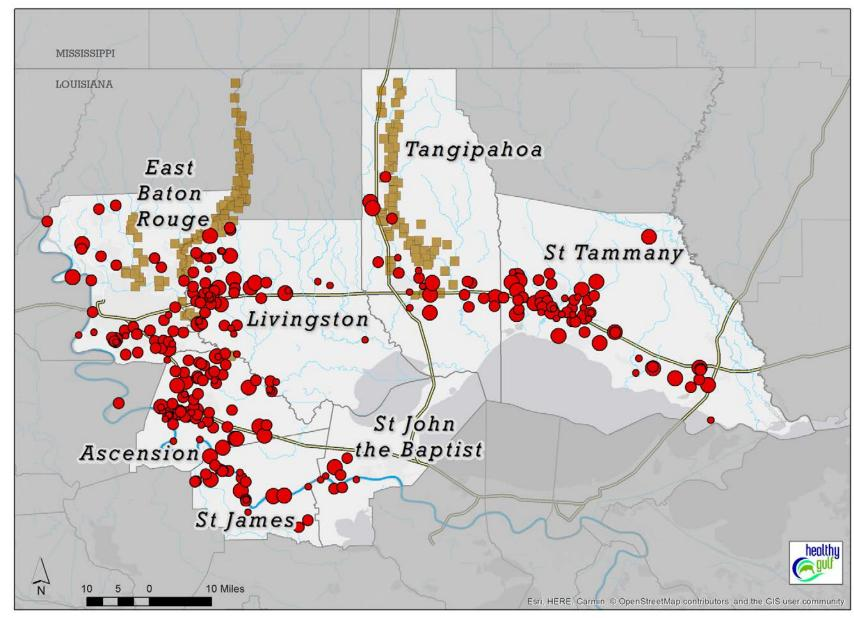
Raising Homes - protecting wetlands Assist in funding elevation of



homes and structures on the northshore

-							
	Parish	2014	2015	2016	2017	2018	Total
	East Baton Rouge	14	24	37	48	70 🧎	1,215
	Livingston	48	67	14	369	475 <i>\$</i>	1,215
	Ascension	509	234	262	58	93	
	St James	1	191	40	47	121 }	1,296
	St John the Baptist	25	150	0	3	0	
	St Tammany	497	92	78	64	⁵⁰⁹ }	1 41 4
	Tangipahoa	5	61	54	28	20)	1,414
	Total	1,099	819	485	617	1,288	

Restore abandoned gravel mines





Wetland Municipal Sewage Assimilation

June 25, 2006 (pre discharge)



November 29, 2011 (60 months discharge)





Education Programs





Access to the Lake-Lincoln Beach



Money to local organizations

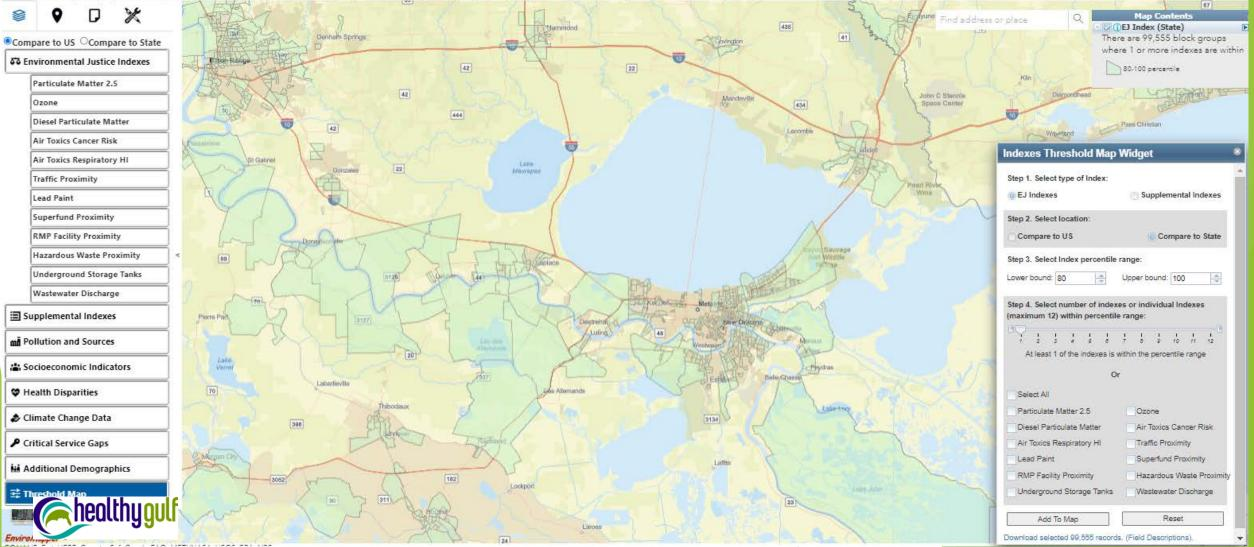
Local Control



Environmental Justice

SEPA EJSCREEN EPA's Environmental Justice Screening and Mapping Tool (Version 2.11)

Please note: Territory data (except Puerto Rico) is not available as comparable to the US. It is only comparable to the territory itself by using the 'Compare to State' functionality. Likewise, some of the indicators may not be available for territories.



EJScreen Website | Mobile | Glossary | Help

Thank You

Matt Rota Healthy Gulf matt@healthygulf.org

